#### U.S. DEPARTMENT OF HOMELAND SECURITY FEDERAL EMERGENCY MANAGEMENT AGENCY National Flood Insurance Program

#### **ELEVATION CERTIFICATE**

Important: Read the instructions on pages 1-9.

710/90

OMB No. 1660-0008

Expiration Date: July 31, 2015

IIS =			101: 1	-	373/ IAIRA	DMATION	1-77	- Constitution	
	Media C. III	SEC1	ION A	- PROPE	KIY INFO	KINATION	4300	ORTHNS!	URANGE COMPANY USE
A1. Building Owner's Name							.init		2 (50)4
A2. Building Street Address 423 Bay Ave.	(including Apt.,	Unit, Suite, and/or I						Company	NAIC Number:
City CITY OF SOMER	SPOINT	11		State NJ	ZIP Cod	le 08244			
A3. Property Description (L BLOCK 910 LOT 9.03	ot and Block Nur	mbers, Tax Parcel N	lumber,	, Legal Desc	ription, etc.)	)			
<ul> <li>A4. Building Use (e.g., Res</li> <li>A5. Latitude/Longitude: Lat</li> <li>A6. Attach at least 2 photog</li> <li>A7. Building Diagram Numb</li> <li>A8. For a building with a crail</li> <li>a) Square footage of color</li> <li>b) Number of permane or enclosure(s) with</li> <li>c) Total net area of flood</li> <li>d) Engineered flood op</li> </ul>	. N 39.3188 Lor graphs of the builder <u>5</u> awispace or enci- crawispace or enci- ent flood opening in 1.0 foot above od openings in A penings?	ng. W 074.5875 Holding if the Certificate losure(s): closure(s) gs in the crawlspace e adjacent grade A8.b	rizontal te is bei <u>N/A</u> N/A <u>N/A</u>	Datum:  ing used to o  sq ft  sq in	NAD 1927 obtain flood i A9. Fo a) b)	NAD 198 insurance. or a building w Square foot Number of within 1.0 fo Total net ar Engineered	vith an attach tage of attach permanent fl oot above ad rea of flood of I flood openi	ched garage lood oper djacent gr openings ings?	ge <u>N/A</u> sq ft nings in the attached garage rade <u>N/A</u>
	SEC1	TION B - FLOOD	INSUI	RANCE RA	TE MAP (	FIRM) INFO	DRMATION	V	
B1. NFIP Community Name CITY OF SOMERS POINT	& Community N 340017	lumber		ounty Name NTIC COUN	TY		1 .	B3. State NJ	1
B4. Map/Panel Number	B5. Suffix	B6. FIRM Index I	Date	Effective/	RM Panel Revised Da 17/1982	. 1 –	8. Flood Zone(s) A5		ase Flood Elevation(s) (Zone O, use base flood depth)
340017 /0001 B10. Indicate the source of	B the Base Flood F		) Or boo			Item R9		.1	
B10. Indicate the source of t ☐ FIS Profile		elevation (BFE) data ☐ Community De			n entered in Other/Soul			ű.	
B11. Indicate elevation datu	m used for BFE	in Item B9: NG	VD 192	.9 □	<b>NAVD 198</b>	8	ner/Source: _		
B11. Indicate elevation data  B12. Is the building located  Designation Date:	in a Coastal Bar	rier Resources Syst	tem (CB	BRS) area or CBRS	Otherwise I	Protected Are	ea (OPA)?		☐ Yes       No
	SECTIO	N C – BUILDING	ELEV	ATION INF	ORMATIC	ON (SURVE	Y REQUIR	RED)	
C1. Building elevations are  *A new Elevation Certifi C2. Elevations – Zones A1- below according to the Benchmark Utilized: pri Indicate elevation datur Datum used for building	cate will be requing A30, AE, AH, A building diagram wate mused for the elements.	(with BFE), VE, V1- a specified in Item A evations in items a)	tion of th -V30, V 7. In Pu Vei through	he building is / (with BFE), uerto Rico on rtical Datum: h h) below.	AR, AR/A, Ally, enter me  NGVD 192  NGVD 193	eters. <u>29</u>	.1–A30, AR// D 1988 □ O	AH, AR/A	rce:
							Check		surement used.
a) Top of bottom floor (		ent, crawispace, or	enciosu	ıre floor)		13.3		⊠ feet	meters
b) Top of the next higher		iural mambar 0/7-	100 ant	νΛ		<u>N/A</u> . 11.3		⊠ feet ⊠ feet	☐ meters ☐ meters
<ul><li>c) Bottom of the lowest</li><li>d) Attached garage (top</li></ul>		tural member (V Zol	ires UNI)	<b>3</b> /		11.3 N/A.		⊠ feet	☐ meters
e) Lowest elevation of a (Describe type of eq	machinery or equuipment and loca	ation in Comments)	e buildi	ing		***	•	⊠ feet	meters
f) Lowest adjacent (fin	ished) grade nex	t to building (LAG)				6. <u>4</u>		⊠ feet	☐ meters
g) Highest adjacent (fir h) Lowest adjacent gra	nished) grade ne: de at lowest elev	xt to building (HAG) ration of deck or sta	irs. incl	uding structu	ıral support	<u>7.2</u> <u>N/A</u>		⊠ feet ⊠ feet	☐ meters ☐ meters
ii) Lowest aujacent gra		ON D - SURVEY					RTIFICATION		6
This certification is to be s information. I certify that the I understand that any false.  Check here if comme	ne information on e statement may	n this Certificate rep be punishable by fil	resents ne or im	my best effo nprisonment	orts to interp under 18 U.	ret the data a S. Code, Sec in Section A	etion 1001.  provided by		PLACE
				nsed land su	rveyor?	⊠ Yes I	□ No		(2) (E) (A)
Certifier's Name Paul M. H	(oelling, PLS, CF	FM .				mber NJ24G	S 04328800		特在發行
Title Licensed Land Surve	eyor	Company Name	Paul	H. Koelling 8	k Associates				
Address 2161 Shore Roa	ad	City Linwood			State NJ	ZIP Code 0			
Signature	200	Date 1/8/15			Telephone	(609) 927-02	279		

MITURIANI: IN THESE SDACES. COI	by the corresponding inform	ation from Se	ction A.		OR INSURANCE COMPANY USE ,
Building Street Address (including Apt., L 123 Bay Ave.	The second secon			Į.	Policy Number:
City SOMERS POINT	Sta	ate NJ ZIP	Code 0824	4	Company NAIC Number:
SECTION D	- SURVEYOR, ENGINEER,	OR ARCHITEC	T CERTIF	ICATION (CO	NTINUED)
Copy both sides of this Elevation Certific	ate for (1) community official, (2) i	nsurance agent/o	ompany, an	d (3) building ov	vner.
Comments *B8 & B9.) FEMA Flood Hazard Resou Furnace elevation is 13.4, hot water hea	rces Map Zone AE 10Base Flo ter elevation is 13.3, electrical outl	ood Elevation 10 lets elevatuon 11	ft. (NAVD88 0	) converted = 1	1.3 ft. (NGVD29)
Signature		Date 1/8/	15		
Mind - tool		VEY NOT BEO	IIDED) E(	OP ZONE AO	AND ZONE A (WITHOUT BEE)
SECTION E - BUILDING ELEV					
b) Top of bottom floor (including b E2. For Building Diagrams 6–9 with po (elevation C2.b in the diagrams) of E3. Attached garage (top of slab) is E4. Top of platform of machinery and/	ade, if available. Check the meast the following and check the appropent grade (LAG). asement, crawlspace, or enclosur asement, crawlspace, or enclosur ermanent flood openings provided of the building is [ feet met for equipment servicing the building umber is available, is the top of the	e) is e) is e) is erection A Iten feet	ow whether  fee fee s 8 and/or s above below feet feet evated in ac	the elevation is  the meters  the meters  the meters  the meters  the meters  the meters  the HAG. meters  alternation and the the HAG.	above or below the highest adjacent above or below the HAG. above or below the LAG. 9 of Instructions), the next higher floore HAG. bove or below the HAG.
	Unknown. The local official must F - PROPERTY OWNER (OR				IFICATION
The property owner or owner's authorize or Zone AO must sign here. The statem	ed representative who completes	Sections A, B, an	d E for Zone	A (without a Fi	
Property Owner's or Owner's Authorized	d Representative's Name				
Address		City		State	ZIP Code
Signature		Date	-	Teleph	none
Comments					☐ Check here if attachm
	SECTION G - COMMUI	NITY INFORMA	ATION (OF	TIONAL)	- complete Sections A. P. C. (or E), an
is authorized by law to certify e	applicable item(s) and sign below.	on that has been see source and date	signed and so of the elev	sealed by a licer ation data in the	sed surveyor, engineer, or architect v Comments area below.)
<ul><li>A community official completes</li><li>The following information (Item</li></ul>	ns G4-G10) is provided for commu	unity floodplain m	anagement	purposes.	
3. The following information (Item	ns G4-G10) is provided for commu	unity floodplain m	anagement	purposes.	mpliance/Occupancy Issued
G3.  The following information (Item G4. Permit Number G7. This permit has been issued for: G8. Elevation of as-built lowest floor (in G9. BFE or (in Zone AO) depth of flood	G5. Date Permit Issued    New Construction   cluding basement) of the building site:	unity floodplain m	anagement G6. Date (	purposes.	
G3.  The following information (Item G4. Permit Number G7. This permit has been issued for: G8. Elevation of as-built lowest floor (in G9. BFE or (in Zone AO) depth of flood	G5. Date Permit Issued    New Construction   cluding basement) of the building site:	unity floodplain m	G6. Date Covernent    feet   feet	purposes.  Certificate Of Co  meters meters	mpliance/Occupancy Issued  Datum Datum
G3. The following information (Item G4. Permit Number G7. This permit has been issued for: G8. Elevation of as-built lowest floor (in G9. BFE or (in Zone AO) depth of flood G10. Community's design flood elevation	G5. Date Permit Issued    New Construction   cluding basement) of the building site:	Substantial Impr	G6. Date Covernent    feet   feet	purposes.  Certificate Of Co  meters meters	mpliance/Occupancy Issued  Datum Datum
G3.  The following information (Item G4. Permit Number G7. This permit has been issued for: G8. Elevation of as-built lowest floor (in G9. BFE or (in Zone AO) depth of flood G10. Community's design flood elevation Local Official's Name	G5. Date Permit Issued    New Construction   cluding basement) of the building site:	Substantial Impr	anagement G6. Date Covement feet feet feet	purposes.  Certificate Of Co  meters meters	mpliance/Occupancy Issued  Datum Datum

## **Building Photographs**

F# (2)	Continuation	For Insurance Company Use:	
Building Street Address (including 423 Bay Ave.	Policy Number		
City	State	ZIP Code	Company NAIC Number
Somers Point	NJ	08244	

If submitting more photographs than will fit on the preceding page, affix the additional photographs below. Identify all photographs with: date taken; "Front View" and "Rear View"; and, if required, "Right Side View" and "Left Side View."





Front View - Date of Photograph: (See Photo Stamp)

Rear View - Date of Photograph: (See Photo Stamp)





Right Side View - Date of Photograph: (See Photo Stamp)

Left Side View – Date of Photograph: (See Photo Stamp)

		6 . 6 . 5 . 5 . 5 . 5 . 5 . 5 . 5 . 5 .
		es Āl

U.S. DEPARTMENT OF HOMELAND SECURITY FEDERAL EMERGENCY MANAGEMENT AGENCY National Flood Insurance Program

# **ELEVATION CERTIFICATE**

Important: Read the instructions on pages 1-9.

910/9.03

OMB No. 1660-0008

Expiration Date: July 31, 2015

				•			
		SEC	TION A - PRO	PERTY INFOR	RMATION	Company of the last of the las	WRANCE COMPANY USE
A1. Building Owner's Nam					111 111	Policy No	mber:
A2. Building Street Addres 423 Bay Ave.		Unit, Suite, and/or	Bldg. No.) or P.0	D. Route and Box	No.	Company	<sup>n</sup> NAIC Nümber:
City CITY OF SOME	RS POINT	123	State N	IJ ZIP Code	08244		
A3. Property Description ( BLOCK 910 LOT 9.03	Lot and Block Nu	mbers, Tax Parcel	Number, Legal D	escription, etc.)			
A4. Building Use (e.g., Re A5. Latitude/Longitude: La A6. Attach at least 2 photo A7. Building Diagram Num A8. For a building with a c a) Square footage of b) Number of permar or enclosure(s) wit c) Total net area of fi	at. N 39.3188 Lographs of the builder 5 rawlspace or enc crawlspace or encent flood opening hin 1.0 foot above ood openings in Appenings?	ng. W 074.5875 Ho Ilding if the Certifica Iosure(s): closure(s) ps in the crawlspace adjacent grade A8.b Yes No	orizontal Datum: Ite is being used  N/A sq ft  N/A sq in	NAD 1927 ( to obtain flood in  A9. For a) b) c) d)	surance.  a building with an att. Square footage of att Number of permanen within 1.0 foot above Total net area of flood Engineered flood ope	ached gara It flood oper adjacent gr d openings enings?	ge <u>N/A</u> sq ft nings in the attached garage rade <u>N/A</u>
	SECT	ION B - FLOOD	INSURANCE	RATE MAP (F	IRM) INFORMATION	ON	
B1. NFIP Community Nam CITY OF SOMERS POINT		lumber	B2. County Na ATLANTIC CC			B3. State NJ	
B4. Map/Panel Number	B5. Suffix	B6. FIRM Index I	Effect	'. FIRM Panel ive/Revised Date	B8. Flood Zone(s) A5	B9. B	ase Flood Elevation(s) (Zone O, use base flood depth)
340017 /0001 310. Indicate the source of	the Base Flood F	11/17/1982		11/17/1982			9
☐ FIS Profile  311. Indicate elevation date  B12. Is the building located Designation Date:	um used for BFE in a Coastal Bar	rier Resources Sys	VD 1929 tem (CBRS) area CBRS	☐ OPA	Other/Source		☐ Yes
	SECTIO	N C – BUILDING	ELEVATION	INFORMATIO	N (SURVEY REQU	IRED)	
C1. Building elevations are  *A new Elevation Certif  C2. Elevations – Zones A1- below according to the Benchmark Utilized: pr Indicate elevation datu Datum used for buildin	icate will be requi -A30, AE, AH, A building diagram ivate m used for the ele	(with BFE), VE, V1- specified in Item A	ion of the buildir -V30, V (with BF 7. In Puerto Ricc Vertical Dat through h) belov	ig is complete. E), AR, AR/A, Al o only, enter mete um: <u>NGVD 1929</u> v. ⊠ NGVD 192	ers. ! 9	CVAH, ARVA	
							surement used.
a) Top of bottom floor (     b) Top of the next high		ent, crawispace, or	enciosure floor)		<u>13.3</u> N/A	⊠ feet ⊠ feet	☐ meters ☐ meters
c) Bottom of the lowes		ural member (V Zo	nes only)	_	11.3	⊠ feet	meters
d) Attached garage (to		•	• •		N/A.		meters
e) Lowest elevation of (Describe type of ed	machinery or equi	ipment servicing thation in Comments)	e building	:	·***	⊠ feet	☐ meters
f) Lowest adjacent (fir	iished) grade nex	t to building (LAG)			<u>6</u> . <u>4</u>	⊠ feet	meters
g) Highest adjacent (fi	nished) grade nex	kt to building (HAG)	irs, includina str		<u>7.2</u> N/A.	⊠ feet ⊠ feet	☐ meters ☐ meters
n) Lowest adjacent gra					TECT CERTIFICAT	TION	
This certification is to be s							
information. I certify that t I understand that any fals	he information on e statement may	this Certificate rep be punishable by fi	resents my best ne or imprisonm	efforts to interpre ent under 18 U.S	. Code, Section 1001		
	ents are provided	on back of form.	Were latitude licensed land	and longitude in	Section A provided b	y a	21.04 (14.) V 21.14
○ Check here if attach     ○ different Name Payl M.     ○ differe		:NA	iicensed iand		per NJ24GS 0432880	00	, <b>42</b> ,844
Certifier's Name Paul M.  Title Licensed Land Surv		Company Name	Paul H. Koellii				(
Address 2161 Shore Ro		City Linwood			ZIP Code 08221		
		Date 1/8/15		Telephone (	609) 927-0279		
Store.	Toole						

Radio atala fan annalminelinn


MPORTANT: In these spaces, copy the co	orresponding information from Se	ction A.		FOR INSURANCE COMPANY USE
uilding Street Address (Including Apt., Unit, Suite 23 Bay Ave.	, and/or Bldg. No.) or P.O. Route and Bo	x No.		Poligy/Number
Ity SOMERS POINT		Code 0824		Company NAIC Number
SECTION D - SUR	VEYOR, ENGINEER, OR ARCHITEC	CT CERTIF	ICATION (C	ONTINUED)
ppy both sides of this Elevation Certificate for (1)				
omments B8 & B9.) FEMA Flood Hazard Resources Map urnace elevation is 13.4, hot water heater elevat	Zone AE 10Base Flood Elevation 10 ion is 13.3, electrical outlets elevatuon 1	ft. (NAVD88 1.0	) converted =	11.3 ft. (NGVD29)
ignature	Date 1/8	3/15		
There - wallen			ND 70ME A	AND ZONE A OMITHOUT BEEL
SECTION E - BUILDING ELEVATION I	NFORMATION (SURVEY NOT REC	WIKED) FO	OR ZUNE A	S AND ZONE A (WITHOUT BILL)
	allable. Check the measurement used. In ing and check the appropriate boxes to site (LAG).  I, crawlspace, or enclosure) is  If flood openings provided in Section A Ite ding is feet meter above coment servicing the building is available, is the top of the bottom floor even. The local official must certify this information of the servicing the servicing the servicing the servicing the bottom floor even. The local official must certify this information.	how whether ferms 8 and/or above feet below feet levated in accompation in Section	the elevation  the elevation  the meters  (see pages to below the HAG.  meters  cordance with etion G.	Is above or below the highest adjacent above or below the HAG. above or below the LAG. B-9 of Instructions), the next higher floothe HAG.  above or below the HAG. the community's floodplain manageme
he property owner or owner's authorized repres	sentative who completes Sections A, B, a	nd E for Zon	e A (without a	FEMA-issued or community-issued BF
	41 A D 1	t of my know	rledge.	
or Zone AO must sign here. The statements in S		it of filly know		
r Zone AO must sign here. The statements in S		it of filly know		
r Zone AO must sign here. The statements in S roperty Owner's or Owner's Authorized Repres		t of my know	State	e ZIP Code
or Zone AO must sign here. The statements in S Property Owner's or Owner's Authorized Repres Address	entative's Name	ico my kao	State	e ZIP Code phone
or Zone AO must sign here. The statements in S Property Owner's or Owner's Authorized Repres Address Signature Comments	entative's Name City Date		State Tele	
or Zone AO must sign here. The statements in S Property Owner's or Owner's Authorized Repres Address Signature Comments	entative's Name City Date  ECTION G — COMMUNITY INFORM	ATION (OF	State Tele	phone ☐ Check here if attachn
r Zone AO must sign here. The statements in S Property Owner's or Owner's Authorized Repres Address Signature Comments  Signature  Elevation Certificate. Complete the applicable	entative's Name  City  Date  ECTION G – COMMUNITY INFORM nce to administer the community's floodplate item(s) and sign below. Check the meast	ATION (OF ain managem urement use	State Tele PTIONAL) ent ordinance d in items G8-	phone ☐ Check here if attachm can complete Sections A, B, C (or E), an G10. In Puerto Rico only, enter meters.
r Zone AO must sign here. The statements in S Property Owner's or Owner's Authorized Repres Address Signature Comments  Signature  Light Signature  Signature  Signature  Signature  It is a local official who is authorized by law or ordinate this Elevation Certificate. Complete the applicable of the information in Section C was taken is authorized by law to certify elevation	ECTION G – COMMUNITY INFORM noe to administer the community's floodple item(s) and sign below. Check the meas from other documentation that has been information. (Indicate the source and date the source and date of the source of	ATION (OF ain managem surement use signed and signed an	Tele PTIONAL) ent ordinance d in items G8- sealed by a lic ation data in ti	can complete Sections A, B, C (or E), and G10. In Puerto Rico only, enter meters. ensed surveyor, engineer, or architect the Comments area below.)
r Zone AO must sign here. The statements in S Property Owner's or Owner's Authorized Repres Address Signature Comments  Signature  Comments  Signature  Comments  The local official who is authorized by law or ordinathis Elevation Certificate. Complete the applicable of the information in Section C was taken is authorized by law to certify elevation authorized by law to certify elevation A community official completed Section	ECTION G - COMMUNITY INFORM noe to administer the community's floodplate item(s) and sign below. Check the meast from other documentation that has been information. (Indicate the source and dat E for a building located in Zone A (witho	ATION (OF ain managem surement use signed and se to of the elev ut a FEMA-is	PTIONAL) ent ordinance d in items G8- sealed by a lic ation data in ti sued or comm	can complete Sections A, B, C (or E), and G10. In Puerto Rico only, enter meters. ensed surveyor, engineer, or architect the Comments area below.)
r Zone AO must sign here. The statements in S roperty Owner's or Owner's Authorized Repres ddress signature Comments  Si e local official who is authorized by law or ordinaths Elevation Certificate. Complete the applicable  The information in Section C was taken is authorized by law to certify elevation  A community official completed Section  A community official completed Section  The following information (Items G4–G1	ECTION G – COMMUNITY INFORM noe to administer the community's floodplae item(s) and sign below. Check the meas from other documentation that has been information. (Indicate the source and date for a building located in Zone A (witho 10) is provided for community floodplain r	ATION (OF ain managem urement use signed and a te of the elev ut a FEMA-is management	PTIONAL) ent ordinance d in items G8- sealed by a lic ation data in the	Check here if attachm  Can complete Sections A, B, C (or E), and G10. In Puerto Rico only, enter meters.  ensed surveyor, engineer, or architect on the Comments area below.)  nunity-issued BFE) or Zone AO.
r Zone AO must sign here. The statements in S Property Owner's or Owner's Authorized Repres Address Signature Comments  Since local official who is authorized by law or ordinathis Elevation Certificate. Complete the applicable of the information in Section C was taken is authorized by law to certify elevation  2. A community official completed Section  3. The following information (Items G4–G1)	ECTION G - COMMUNITY INFORM noe to administer the community's floodplate item(s) and sign below. Check the meast from other documentation that has been information. (Indicate the source and dat E for a building located in Zone A (witho	ATION (OF ain managem urement use signed and a te of the elev ut a FEMA-is management	PTIONAL) ent ordinance d in items G8- sealed by a lic ation data in the	can complete Sections A, B, C (or E), and G10. In Puerto Rico only, enter meters. ensed surveyor, engineer, or architect the Comments area below.)
r Zone AO must sign here. The statements in S Property Owner's or Owner's Authorized Repres Address Signature Comments  SI The local official who is authorized by law or ordinathis Elevation Certificate. Complete the applicable is authorized by law to certify elevation 2.  A community official completed Section 3.  The following information (Items G4–G1) G4. Permit Number  G5. Da	ECTION G – COMMUNITY INFORM noe to administer the community's floodplae item(s) and sign below. Check the meas from other documentation that has been information. (Indicate the source and date for a building located in Zone A (witho 10) is provided for community floodplain r	ATION (OF ain managem urement use signed and a te of the elev ut a FEMA-is nanagement	PTIONAL) ent ordinance d in items G8- sealed by a lic ation data in the	Check here if attachm  Can complete Sections A, B, C (or E), and G10. In Puerto Rico only, enter meters.  ensed surveyor, engineer, or architect on the Comments area below.)  nunity-issued BFE) or Zone AO.
r Zone AO must sign here. The statements in S Property Owner's or Owner's Authorized Repres Address Signature Comments  Signature  Comments  Signature  Comments  Signature  Comments  Signature  A local official who is authorized by law or ordinathis Elevation Certificate. Complete the applicable is authorized by law to certify elevation  A community official completed Section  The following information (Items G4–G1  G4. Permit Number  G5. Da  7. This permit has been Issued for:	City  Date  ECTION G - COMMUNITY INFORM nee to administer the community's floodplate item(s) and sign below. Check the meast from other documentation that has been information. (Indicate the source and date for a building located in Zone A (witho 10) is provided for community floodplain rate Permit Issued  w Construction   Substantial Imp	ATION (OF ain managem urement use signed and a te of the elev ut a FEMA-is nanagement	PTIONAL) ent ordinance d in items G8- sealed by a lic ation data in the	Check here if attachm  Can complete Sections A, B, C (or E), and G10. In Puerto Rico only, enter meters.  ensed surveyor, engineer, or architect on the Comments area below.)  nunity-issued BFE) or Zone AO.
r Zone AO must sign here. The statements in S roperty Owner's or Owner's Authorized Repres address signature Comments  Si e local official who is authorized by law or ordinathis Elevation Certificate. Complete the applicable.  The information in Section C was taken is authorized by law to certify elevation  A community official completed Section  A community official completed Section  The following information (Items G4–G1  A. Permit Number  G5. Da  This permit has been issued for:  This permit has been issued for:	ECTION G – COMMUNITY INFORM nee to administer the community's floodplae item(s) and sign below. Check the meas from other documentation that has been information. (Indicate the source and date for a building located in Zone A (witho 10) is provided for community floodplain rate Permit Issued  W Construction   Substantial Impassement) of the building:	ATION (OF ain managem urement use signed and ate of the elevut a FEMA-is management G6. Date (or toverment)	PTIONAL) ent ordinance d in items G8- sealed by a lic ation data in ti sued or comm purposes. Certificate Of C	Check here if attachm  Can complete Sections A, B, C (or E), at G10. In Puerto Rico only, enter meters. ensed surveyor, engineer, or architect the Comments area below.) nunity-issued BFE) or Zone AO.  Compliance/Occupancy Issued
r Zone AO must sign here. The statements in S Property Owner's or Owner's Authorized Repres Address Signature Comments  Signature  Comments  Signature  Signature  Comments  Signature  Sig	ECTION G – COMMUNITY INFORM nee to administer the community's floodplae item(s) and sign below. Check the meas from other documentation that has been information. (Indicate the source and date for a building located in Zone A (witho 10) is provided for community floodplain rate Permit Issued  W Construction   Substantial Impassement) of the building:	ATION (OF ain managem urement use signed and at the of the elevut a FEMA-is management G6. Date (Covernment)	PTIONAL) ent ordinance d in items G8- sealed by a lic ation data in it sued or comm purposes. Certificate Of C	Check here if attachm  Can complete Sections A, B, C (or E), and G10. In Puerto Rico only, enter meters.  Bensed surveyor, engineer, or architect on the Comments area below.)  Bunity-issued BFE) or Zone AO.  Compliance/Occupancy Issued  Datum
r Zone AO must sign here. The statements in S Property Owner's or Owner's Authorized Repres Address Signature Comments  State local official who is authorized by law or ordina this Elevation Certificate. Complete the applicable 1. The information in Section C was taken is authorized by law to certify elevation 2. A community official completed Section 3. The following information (Items G4–G1 G4. Permit Number G5. Da G7. This permit has been Issued for: Ne B. Elevation of as-built lowest floor (Including b 9. BFE or (in Zone AO) depth of flooding at the	ECTION G – COMMUNITY INFORM nee to administer the community's floodplae item(s) and sign below. Check the meas from other documentation that has been information. (Indicate the source and date for a building located in Zone A (witho 10) is provided for community floodplain rate Permit Issued  W Construction   Substantial Impassement) of the building:	ATION (OF ain management use signed and atte of the elevut a FEMA-is nanagement G6. Date (or overnent feet feet	PTIONAL) ent ordinance d in items G8- sealed by a lic ation data in ti sued or comm purposes. Certificate Of C	Check here if attachm  Can complete Sections A, B, C (or E), and G10. In Puerto Rico only, enter meters.  Bensed surveyor, engineer, or architect on the Comments area below.)  Bunity-issued BFE) or Zone AO.  Compliance/Occupancy Issued  Datum  Datum
or Zone AO must sign here. The statements in S Property Owner's or Owner's Authorized Repres Address Signature Comments  Signa	City  Date  ECTION G - COMMUNITY INFORM noe to administer the community's floodpla e item(s) and sign below. Check the meas from other documentation that has been information. (Indicate the source and dat E for a building located in Zone A (witho 10) is provided for community floodplain r ate Permit Issued  w Construction Substantial Imp assement) of the building: building site:	ATION (OF ain management use signed and atte of the elevut a FEMA-is nanagement G6. Date (or overnent feet feet	PTIONAL) ent ordinance d in items G8- sealed by a lic ation data in ti sued or comm purposes. Certificate Of C	Check here if attachm  Can complete Sections A, B, C (or E), and G10. In Puerto Rico only, enter meters.  Bensed surveyor, engineer, or architect on the Comments area below.)  Bunity-issued BFE) or Zone AO.  Compliance/Occupancy Issued  Datum  Datum
or Zone AO must sign here. The statements in S Property Owner's or Owner's Authorized Repres Address  Signature  Comments  Sine local official who is authorized by law or ordinaring this Elevation Certificate. Complete the applicable is authorized by law to certify elevation is authorized by law to certify elevation authorized by law to certify elevation is authorized by law to certify elevation authorize	City  Date  ECTION G - COMMUNITY INFORM noe to administer the community's floodpla e item(s) and sign below. Check the meas from other documentation that has been information. (Indicate the source and dat E for a building located in Zone A (witho 10) is provided for community floodplain r ate Permit Issued  w Construction Substantial Imp assement) of the building: building site:	ATION (OF ain managem urement use signed and ate of the elevate a FEMA-is management G6. Date (or overment feet feet sphone	PTIONAL) ent ordinance d in items G8- sealed by a lic ation data in ti sued or comm purposes. Certificate Of C	Check here if attachm  Can complete Sections A, B, C (or E), and G10. In Puerto Rico only, enter meters.  Bensed surveyor, engineer, or architect on the Comments area below.)  Bunity-issued BFE) or Zone AO.  Compliance/Occupancy Issued  Datum  Datum


LLYATION VENTIL IVATE, pay	T &				
IMPORTANT: In these spaces, co	py the corresponding informa	ation from Se	ction A.	12.00	OR INSURANCE COMPANY USE
Building Street Address (including Apt., I 423 Bay Ave.	Unit, Suite, and/or Bldg. No.) or P.C	). Route and Bo	x No.		oljcy/Number
City SOMERS POINT	Sta	te NJ Zif	Code 0824	4	cmpany/NAIC/Number
SECTION D	) – SURVEYOR, ENGINEER, C	OR ARCHITE	CT CERTIF	ICATION (CO	NTINUED)
Copy both sides of this Elevation Certific	ate for (1) community official, (2) in	surance agent	company, an	d (3) building ov	vner.
Comments **B8 & B9.) FEMA Flood Hazard Resou Furnace elevation is 13.4, hot water hea	rces Map Zone AE 10Base Flooter elevation is 13.3, electrical outle	od Elevation 10 ets elevatuon 1	ft. (NAVD88)	) converted = 1	1.3 ft. (NGVD29)
Signature		Date 1/8	/15		
		EV NOT DEC	I IIDEDI EC	DR ZONE AO	AND ZONE A (WITHOUT BFE)
SECTION E - BUILDING ELEV	ATION INFORMATION (SURV	ETROTREC	(OINED) FC	ON ZONE AU	AND ZONE A (WITHOUT D. E)
For Zones AO and A (without BFE), con and C. For Items E1-E4, use natural graef.  E1. Provide elevation information for the second seco	ade, if avallable. Check the measu he following and check the appropr	rement used. Ir	Puerto Rico	only, enter mete	ers.
b) Top of bottom floor (including b E2. For Building Diagrams 6–9 with per (elevation C2.b in the diagrams) of E3. Attached garage (top of slab) is E4. Top of platform of machinery and/ E5. Zone AO only: If no flood depth n	asement, crawispace, or enclosure asement, crawispace, or enclosure ermanent flood openings provided in the building is feet mete for equipment servicing the building	n Section A Ite feet mete sets above collis bottom floor e	ms 8 and/or 9 rs  above r  below t   feet  evated in acc	et meters contents and the second sec	above or below the HAG. above or below the LAG. of Instructions), the next higher floor HAG. below the HAG. e community's floodplain management
	F - PROPERTY OWNER (OR				IFICATION
	ed representative who completes S	ections A, B, a	nd E for Zone	A (without a FE	EMA-issued or community-issued BFE)
Property Owner's or Owner's Authorized	d Representative's Name				
Address		City		State	ZIP Code
Signature		Date	<del></del>	Teleph	one
Comments					☐ Check here if attachment
	SECTION G - COMMUN				
The local official who is authorized by law of this Elevation Certificate. Complete the	or ordinance to administer the commapplicable item(s) and sign below.	nunity's floodpla Check the meas	in managem urement used	ent ordinance ca i in Items G8-G	n complete Sections A, B, C (or E), and G I0. In Puerto Rico only, enter meters.
G1. The information in Section C w is authorized by law to certify e	ras taken from other documentation elevation information. (Indicate the	that has been source and dat	signed and s e of the eleva	ealed by a licen ation data in the	sed surveyor, engineer, or architect who Comments area below.)
	d Section E for a building located in				nity-issued BFE) or Zone AO.
G3.   The following information (Item	ns G4-G10) is provided for commun	nity floodplain r			
G4. Permit Number	G5. Date Permit Issued		G6. Date C	Certificate Of Co	mpliance/Occupancy Issued
G7. This permit has been issued for:	☐ New Construction ☐ S	Substantial Imp	rovement		
G8. Elevation of as-built lowest floor (in	cluding basement) of the building:		☐ feet	☐ meters	Datum
G9. BFE or (in Zone AO) depth of flood	ing at the building site:		feet [	meters meters	Datum
G10. Community's design flood elevation	n:	<del></del> `—	☐ feet	☐ meters	Datum
Local Official's Name	, , , , , , , , , , , , , , , , , , , ,	Title			
Community Name		Tele	phone		
Signature		Dat	3		
Comments					
					Check here if attachmen

## **Building Photographs**

± ).	Continuation Page				
Building Street Address (includin 423 Bay Ave.	g Apt., Unit, Suite, and/or Bldg.) No. o	or P.O. Route and Box No.	Policy Number		
City Somers Point	State NJ	ZIP Code <b>08244</b>	Company NAIC Number		

If submitting more photographs than will fit on the preceding page, affix the additional photographs below. Identify all photographs with: date taken; "Front View" and "Rear View"; and, if required, "Right Side View" and "Left Side View."






Front View - Date of Photograph: (See Photo Stamp)

Rear View - Date of Photograph: (See Photo Stamp)





Right Side View - Date of Photograph: (See Photo Stamp)

Left Side View - Date of Photograph: (See Photo Stamp)